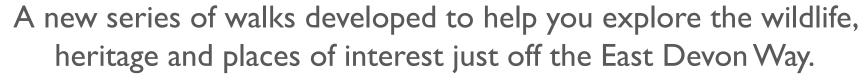
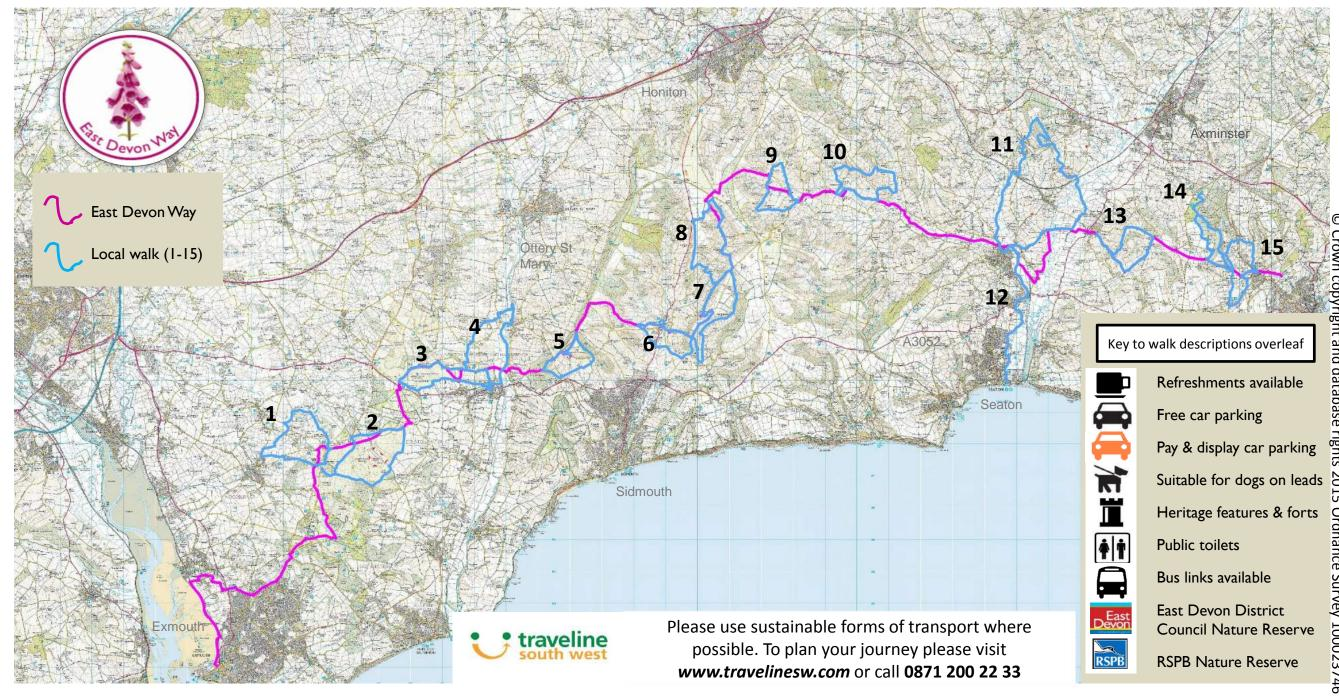


East Devon Way Circulars







I. Woodbury Common Circular

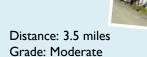
Distance: 4.5 miles Grade: Moderate Approx time: 2hrs 30min



Starts at Woodbury Castle and follows tracks and footpaths to Woodbury village with shops and places to eat. Excellent views of the Exe Estuary on the return leg.







Approx time: 2hrs 15 min

This walk has many fine views both of Sidbury and towards the sea at Sidmouth. There are two steep hills, one ascent and one descent, but the route is not beyond the capabilities of an average walker.



II. Colyton, Shute Hill and **Axe Valley Circular**

Distance: 8.1 miles Grade: Leisurely Approx time: 4hrs



Starting from the central car park in Colyton, this circular walk covers part of the Axe Valley and surrounding countryside with superb views of Musbury Castle hill fort and down the Axe estuary to the sea.



2. Colaton Raleigh **Common Circular**

Distance: 5 miles Grade: Leisurely Approx time: 2hrs 45min



A circular heathland walk, going east from Woodbury Castle Iron Age hill fort across a former Neolithic landscape, with open views to the Jurassic Coast on a clear day.



7. Sidbury, Harcombe & Sweetcombe Circular

Distance: 6.3 miles Grade: Moderate Approx time: 3hrs 10min

Lovely off-road route with views either side of Buckton Hill, passing through a rich mix of habitats and farmland. Starts and finishes in the picturesque village of Sidbury with pub,

shop, buses to and from the coast.





12. Colyton to the Sea Linear

Distance: 3.5 miles Grade: Moderate Approx time: 2hrs 15 min

Starting in the historic town of Colyton this walk takes you along the Coly River and through Seaton Marshes nature reserve to Seaton and the sea. Return via

the same route or catch the Seaton tram.





3. Aylesbeare Common Circular

Distance: 4.6 miles Grade: Leisurely Approx time: 2hrs 40min

Leisurely walk from Newton Poppleford to Aylesbeare and Harpford Commons, Rich in birdlife and with fantastic views of Lyme Bay and, on a good day, all the way to Dartmoor.



8. Knapp Copse Circular

Distance: 4.9 miles Grade: Moderate Approx time: 3hrs



This walk starts and finishes at Knapp Copse nature reserve, a mix of ancient woodland, spring line mires and traditionally managed farmland. This undulating route will reward the walker with fine views of the Roncombe Valley and longer views to the sea at Sidmouth.





13. Musbury Castle Circular

Distance: 4.4 miles Grade: Leisurely Approx time: 2hrs 30 min

This route starts in the pretty village of Musbury



and follows the East Devon Way up to Musbury Castle, an Iron age hill fort with great views over the Axe Valley and on to the sea. Walk continues on to Combpyne, with a possible extension to see Combpyne Church.



4. Newton Poppleford & **River Otter Circular**



Distance: 5.5 miles Grade: Moderate Approx time: 2hrs 45min

A lovely walk through orchards, hamlets and along the River Otter to the Old Mill at Tipton St John. Wind your way back along the river and perhaps stop in at the Golden Lion pub.



9. Church Green & Farway Circular

Distance: 3 miles Grade: Leisurely Approx time: Ihr 50min



A short walk in the Coly Valley through picturesque Devon farmland and the village of Farway with its thatched cottages.



14. Trinity Hill Circular

Distance: 4.5 miles Grade: Leisurely Approx time: 2hrs 20 min

This walk starts in the heathland reserve of Trinity Hill and passes through Forestry Commission woodland and down through Uplyme Pinetum with its broadleaved woodland and towering species of conifers. A short extension to this walk brings you to Uplyme where you can get refreshments, link with public transport or continue on the East Devon Way to Lyme Regis.





5. Fire Beacon Hill Circular

Distance: 3.9 miles Grade: Moderate Approx time: 2hrs

This walk takes in the beautiful heathland and spectacular views of the

coast from Fire Beacon Hill Local Nature Reserve before dropping down to enjoy Harpford Woods and a gentle stroll along the disused Sidmouth to Honiton railway. Passes the Bowd Inn pub at start and









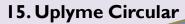
10. Northleigh & Coly **Valley Circular**

Distance: 4 miles Grade: Leisurely Approx time: 2hrs 10 mil

A delightful walk in the Coly Valley with outstanding rural views towards the sea. This walk starts in the village of Northleigh which has an attractive flint and stone church dating from the 14th and 15th Century. The church of St Giles has a beautifully carved doorway, wooden screens and Jacobean pulpit.







Distance: 3.7 miles Grade: Leisurely Approx time: 2hrs

This route takes in a number of superb panoramas of Uplyme and the Dorset coast beyond. Passing right under the iconic Cannington viaduct, this walk takes you through flower rich meadows, wooded valleys and country lanes before returning to Uplyme where you can get refreshments, link with public transport or continue on the East Devon Way to Lyme Regis.



















